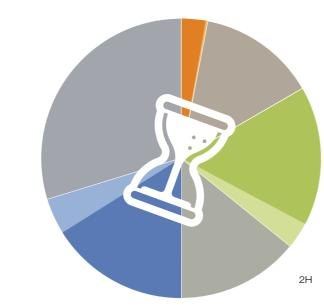
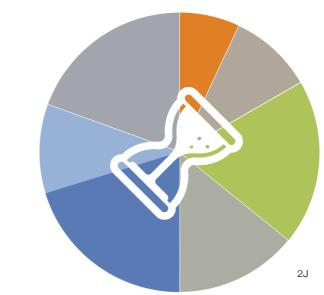
Phased delivery

The masterplan that was granted planning permission in July 2020 will be further developed in detail and built out over a number of years, creating new places complete with buildings, roads, gardens and local facilities.

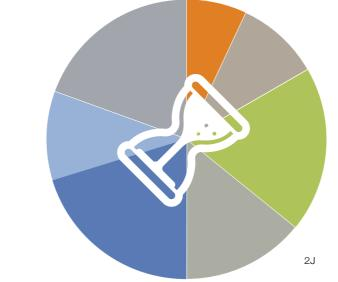


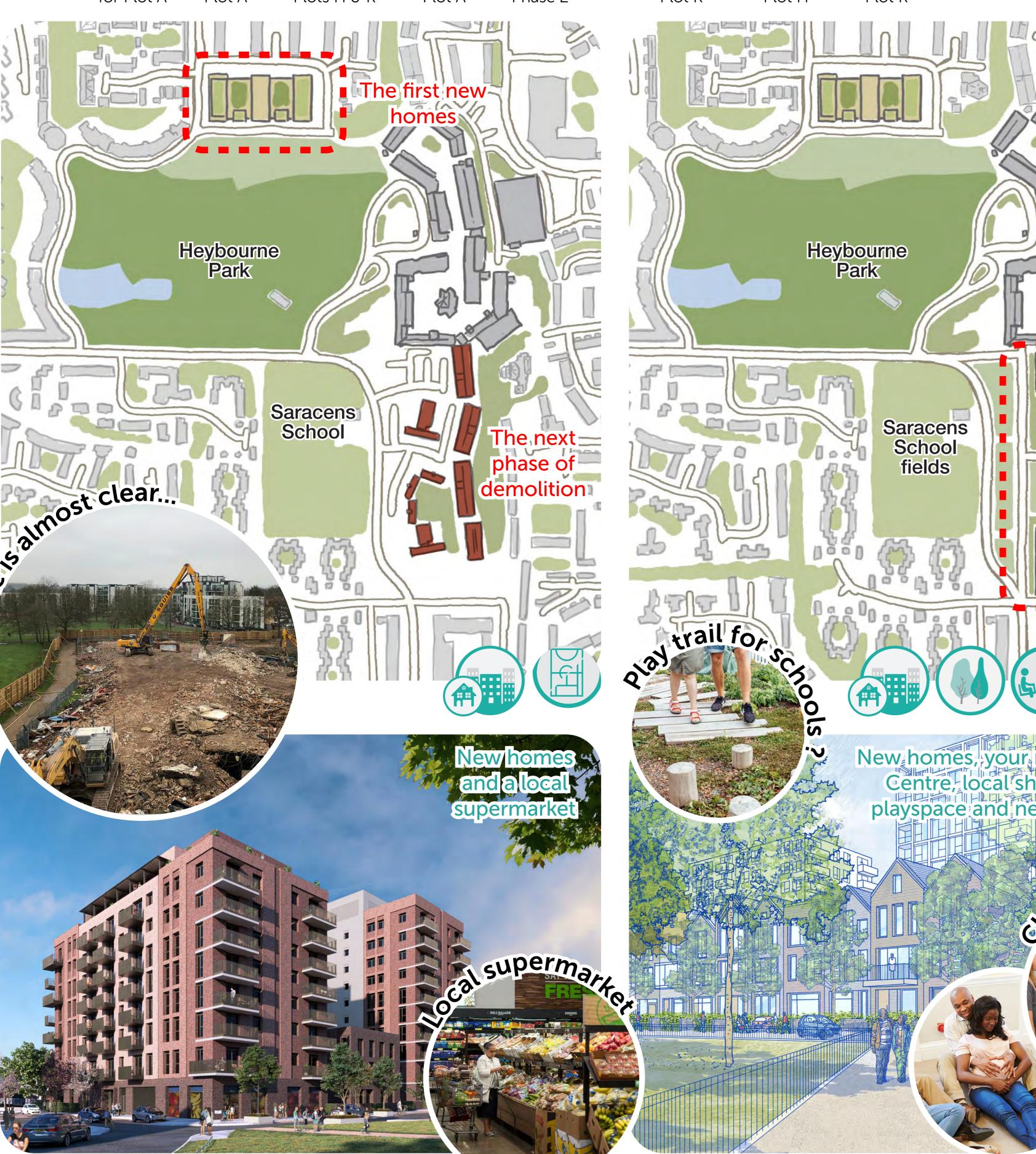




209 homes

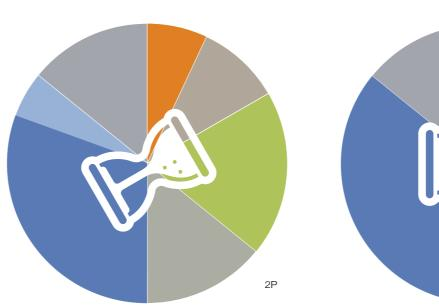


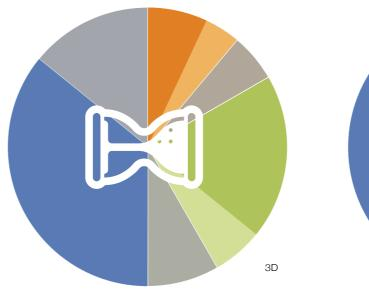


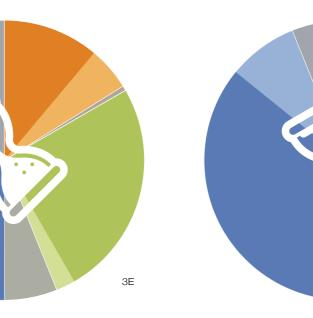


A range of new homes Sketch of Plot H townhouses

Delivering places over time





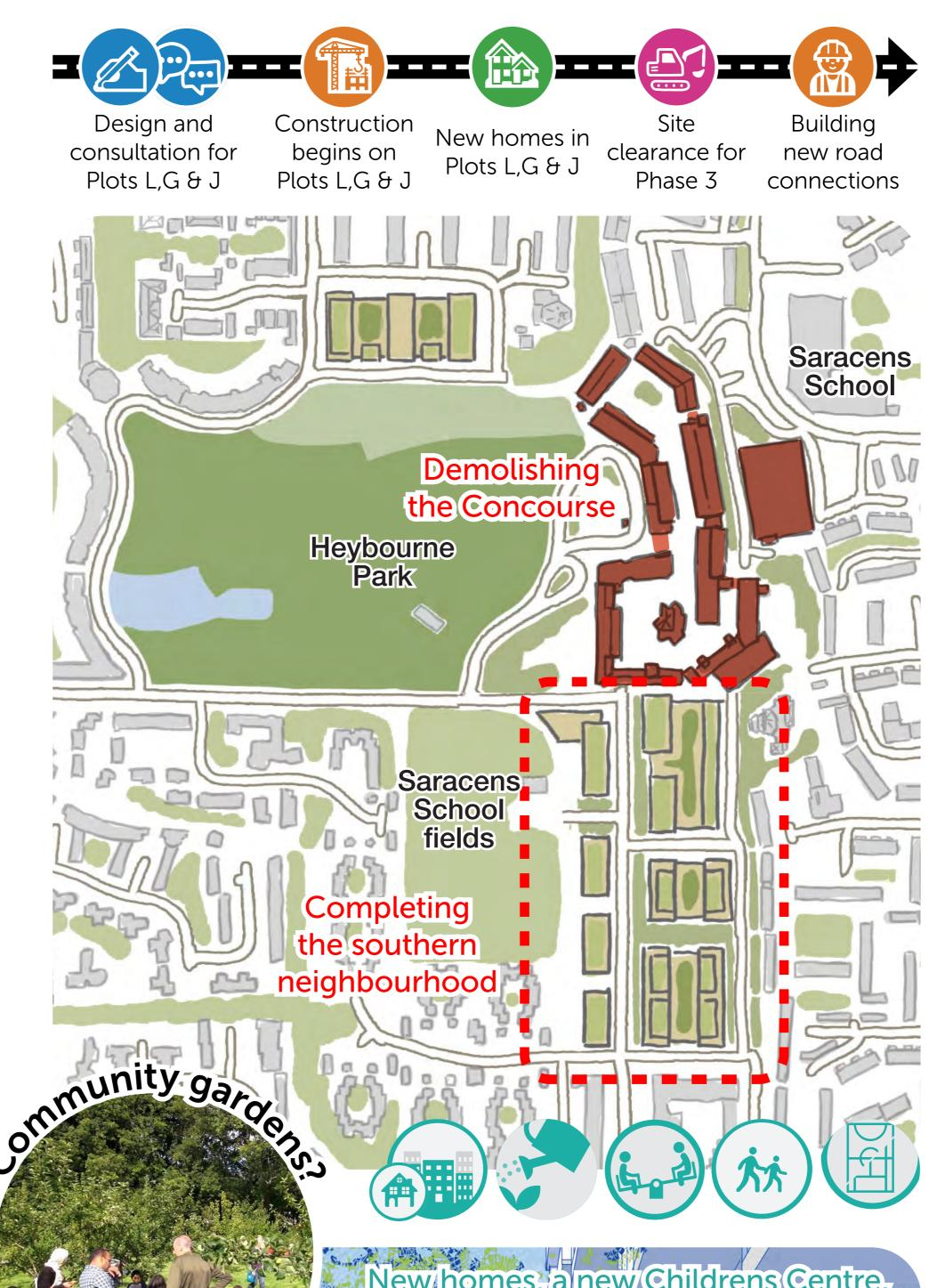




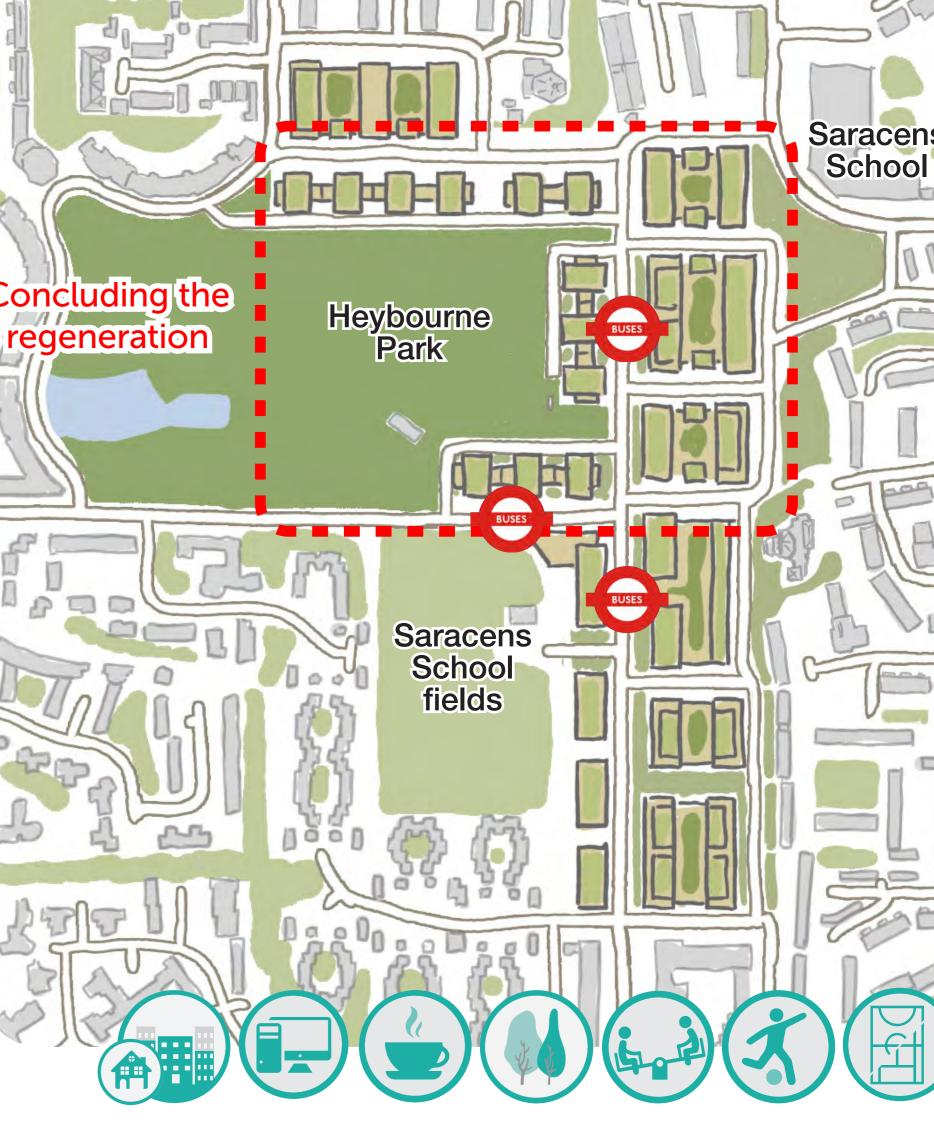
Social rent 346 homes **Shared Ownership** 699 homes Market Rent / Sale 1043 homes

by 2037 2088 homes











Parkside living Sketch of the Terrace



The first new buildings

Artist's impression CGI view of Plot A







New active streets

Sketch of Bristol Avenue



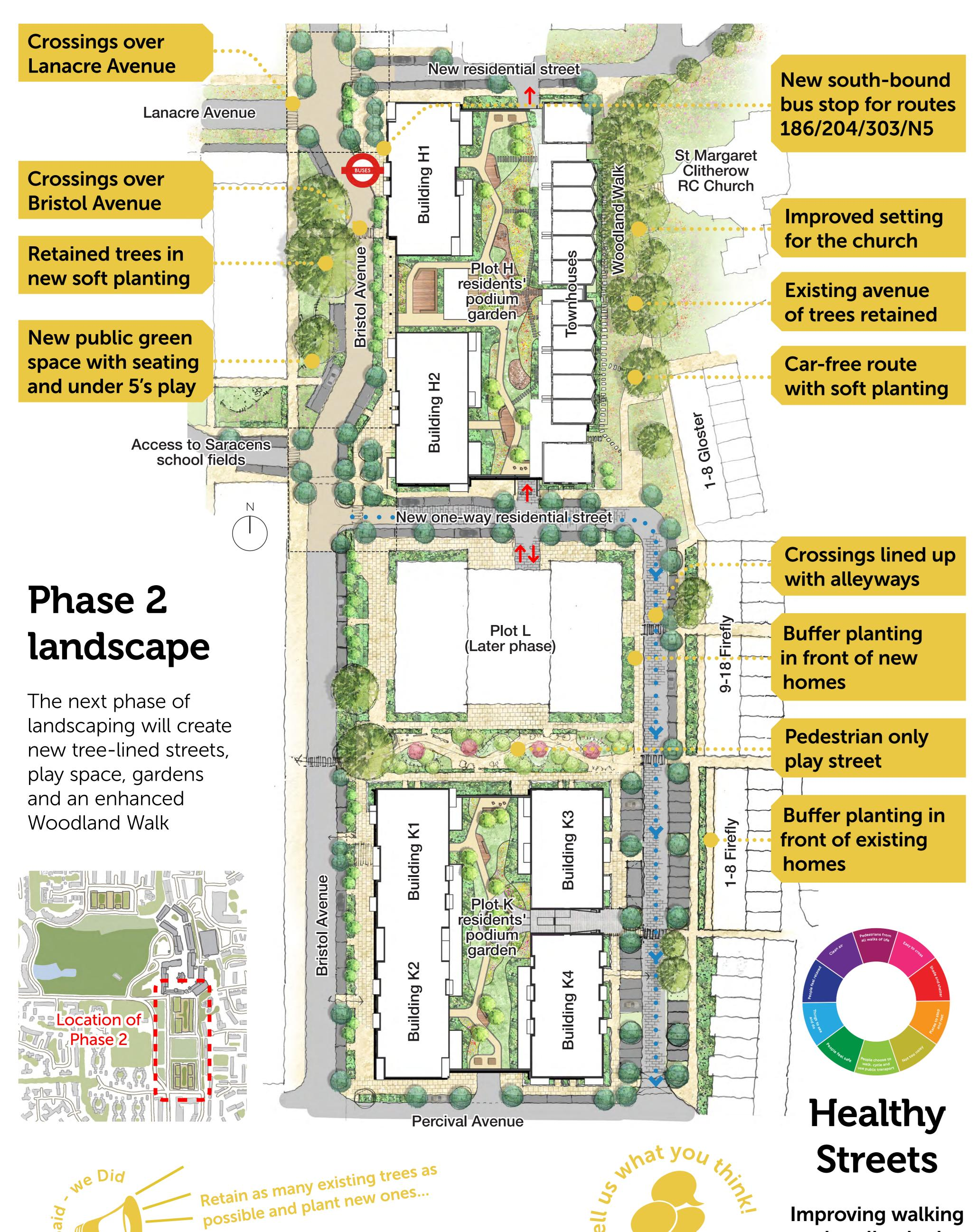
*Wal space



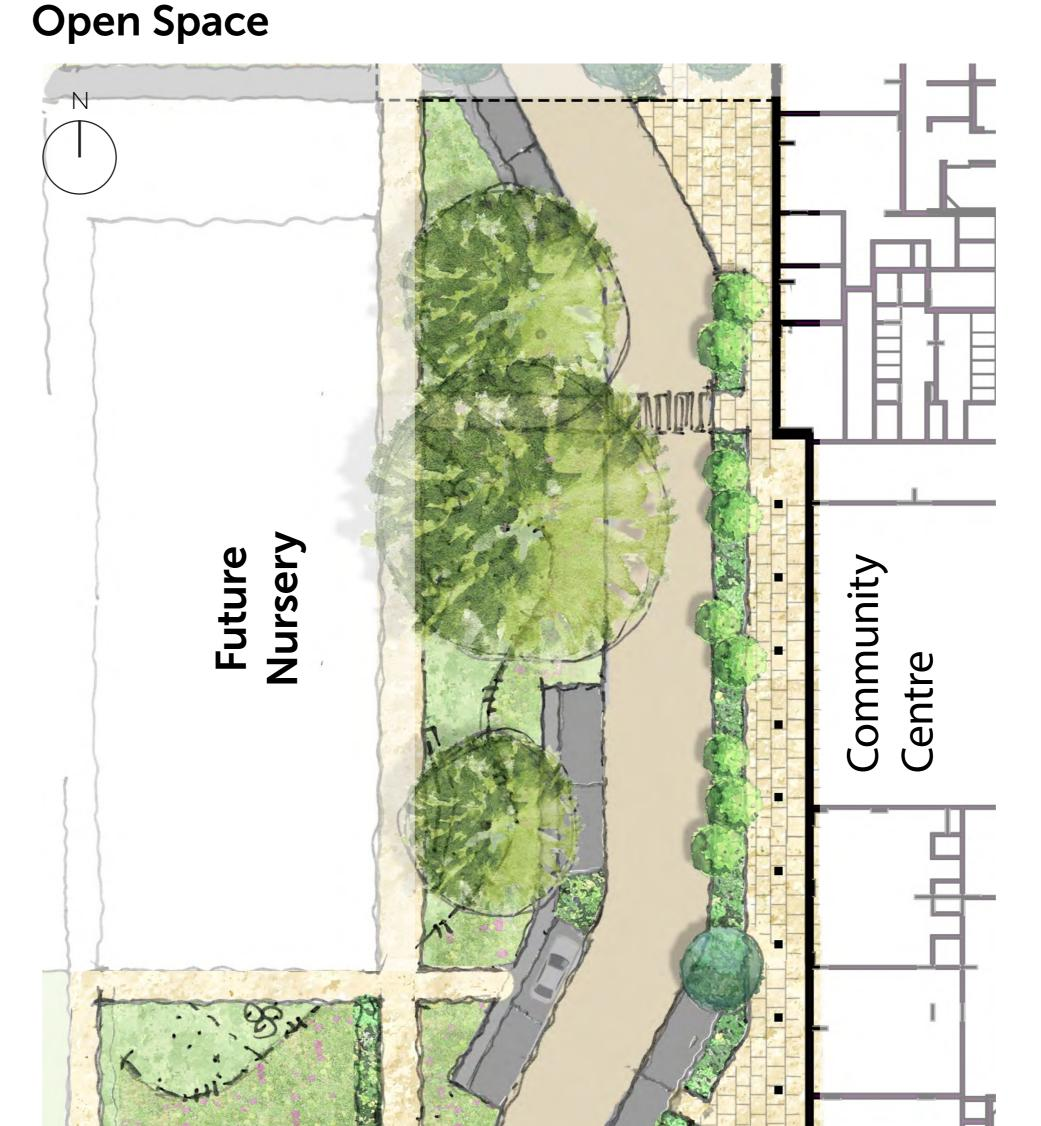




Greening the new spaces



The public realm





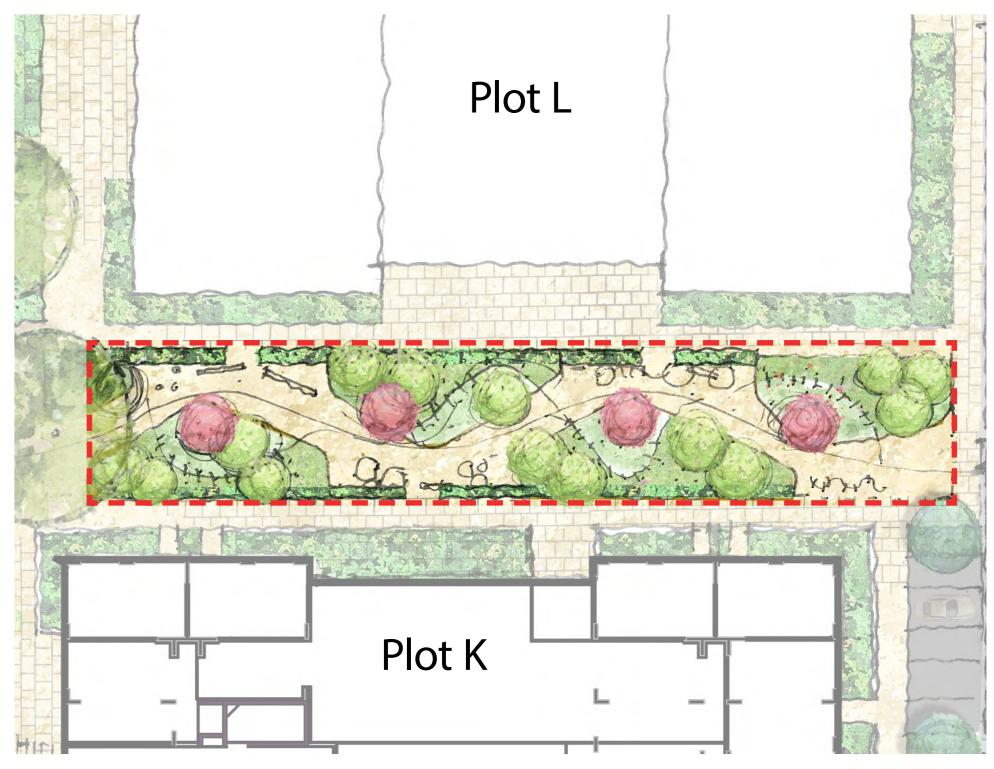









Play Street















Have your say...

- What types of play are most used in the area?
- Are there any specific age groups that need more play and recreation opportunities?
- Would you like to have opportunities for exercise outdoors, like Trim-Trails and outdoor gym equipment?
- What sort of play equipment would you like to see in the public realm, natural play or more traditional fixed play?



email us at GrahamePark@nhg.org.uk







and cycling in the

public realm











The Woodland Walk

St Margaret Clitherow RC Church Plot L (Later phase)

Typical Section - Woodland Walk



What's changed.

- We have removed the street between Block H and St Margaret Clitherow RC Church to create a dedicated pedestrian and cycle route.
- We also have been able to retain most of the existing avenue of London Plane trees.
- There will be controlled vehicle access to service the town houses when required

Precedents







HK205











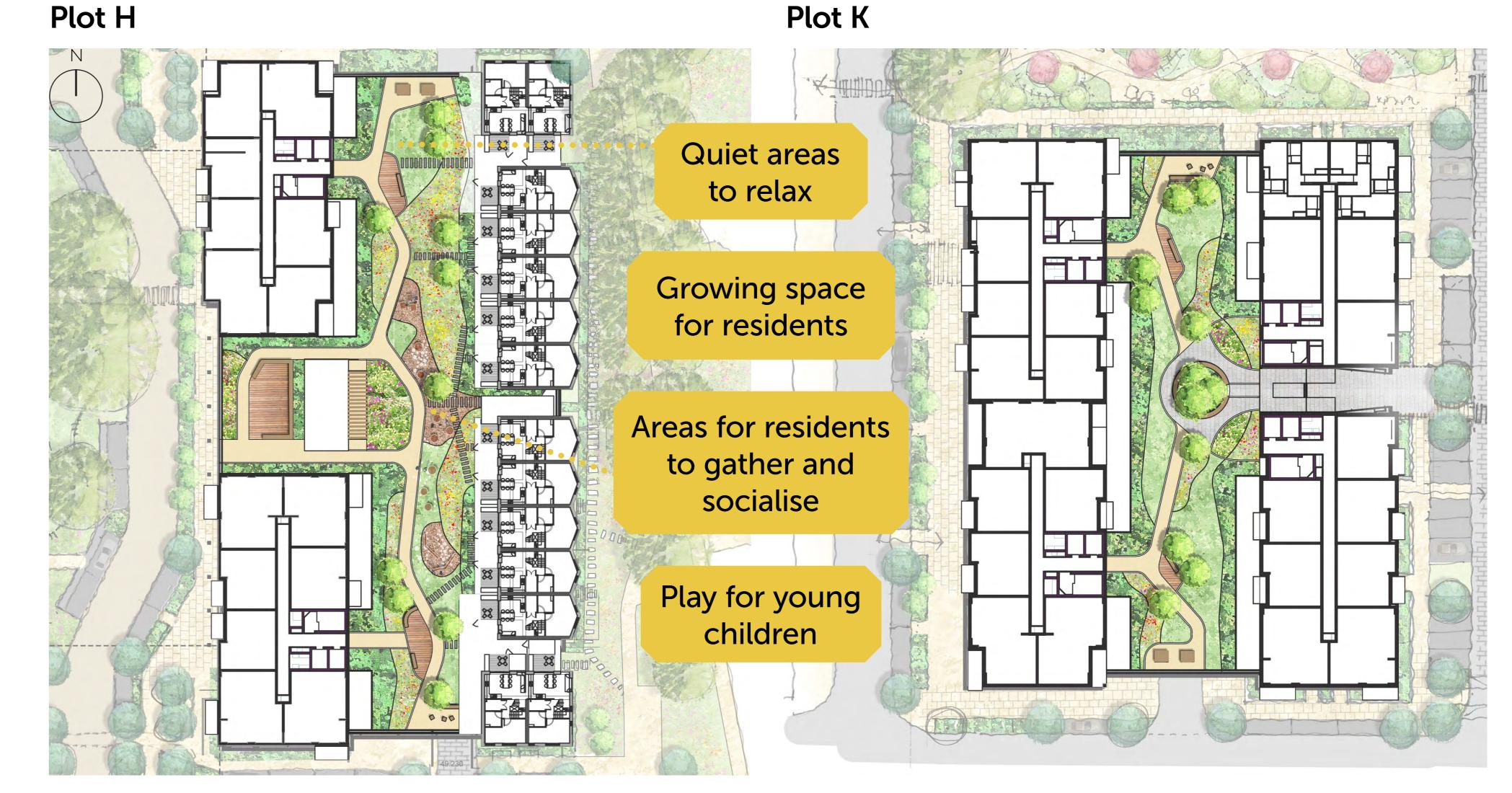
Have your say...

- What would you like to see here?
- Communal Cycle stands?
- Bench Seating?

See more information online:

- Is this a space the church may benefit from using for open days/events?
- Should the woodland walk be left primarily as a biodiverse wildlife corridor?

Communal courtyards


































If you lived here...

- What sort of play spaces would you like?
- Would you be interested in growing your own food or gardening?
- What other shared activities would you like?
- Would you like space for communal events?
- What makes a relaxing space for you?
- What sort of planting would you like to see?




















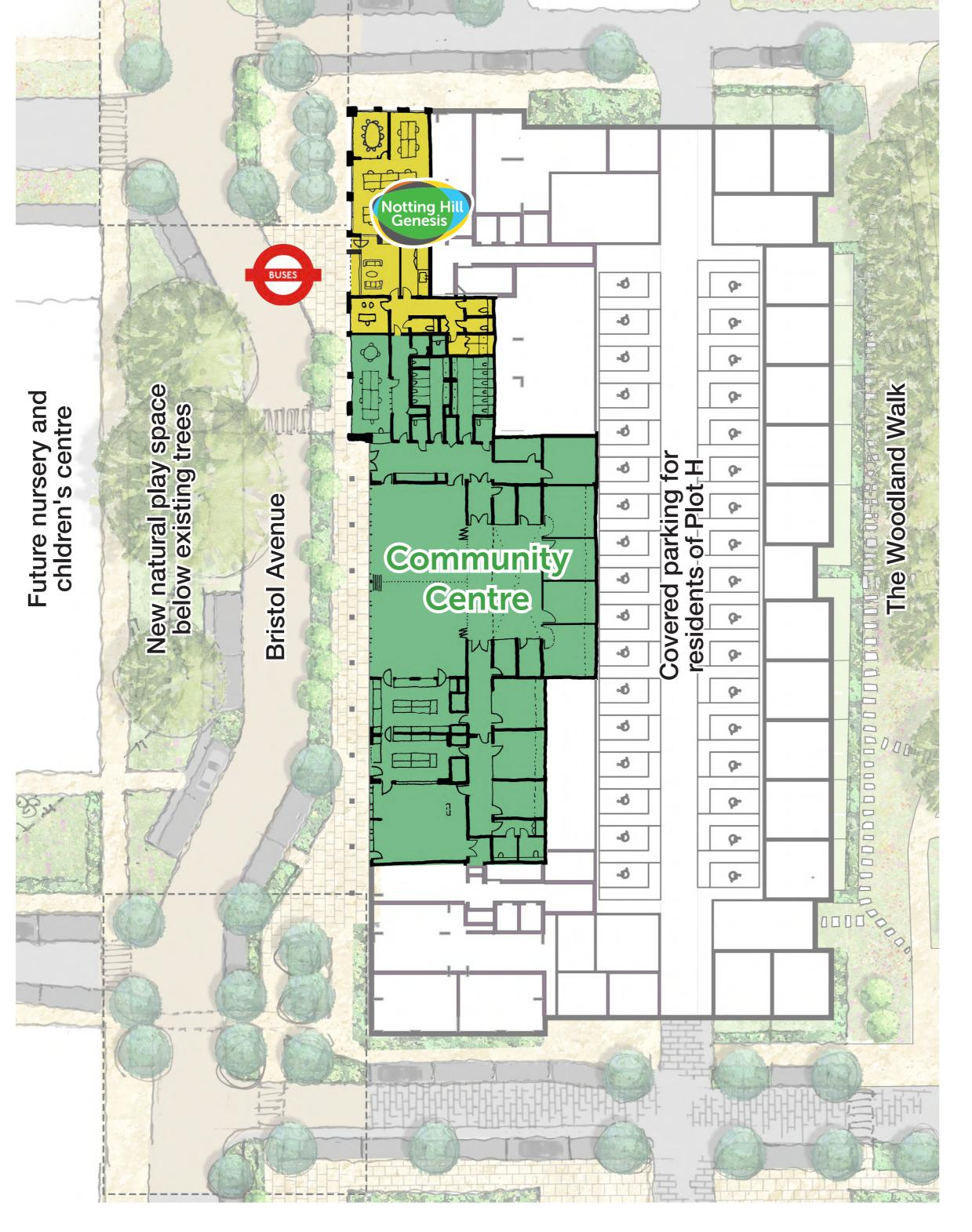


Your new Community Centre will be built on the ground floor of Plot H, approached from Bristol Avenue, at a key location in the heart of the masterplan.


The centre faces onto existing mature planting and links to the site of the future nursery and children's centre.


We have been working closely with the Colindale Communities Trust to develop ideas for the Community Centre and are sharing those here

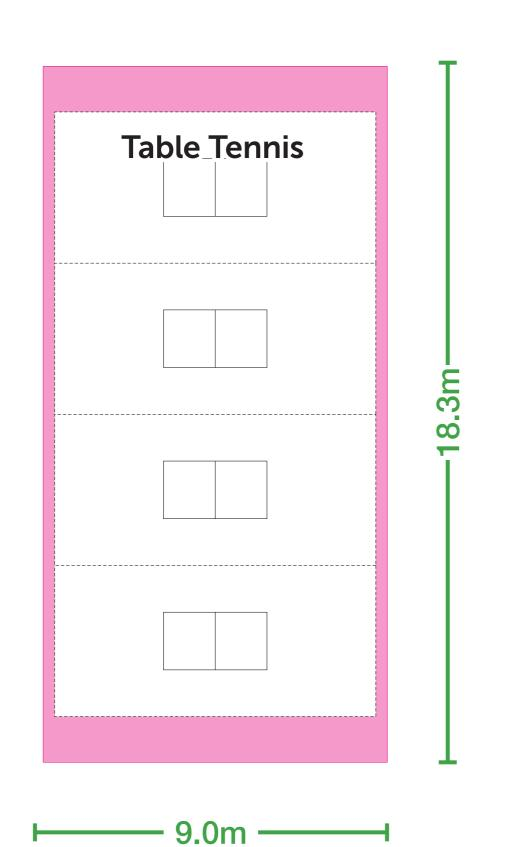




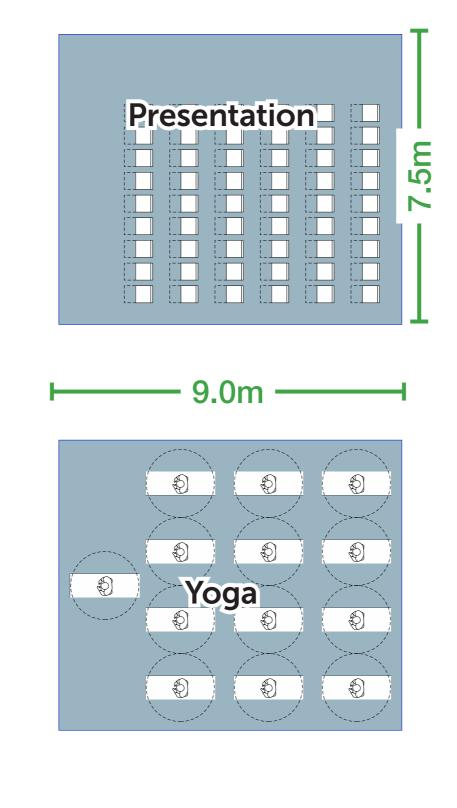
Principal Hall







Secondary Hall



Help us design to meet your needs

Working...

- What sort of businesses might work here?
- Do you run a business looking for space?
- Do you work independently from home?
- Would you be interested in start-up space?
- Would you like to rent a desk space?
- Do you need a space to hold a market?





Gathering...

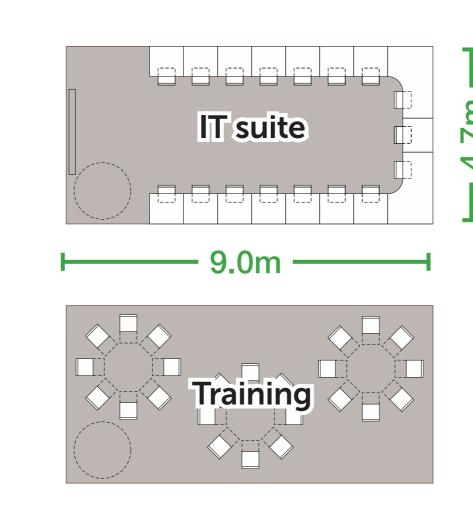
- How would you use a flexible hall?
- Do you have a society or club?
- Would you hold a party or event here?
- Could you use a space for exhibitions?

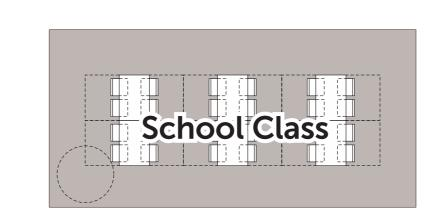
Learning...

- Would you attend fitness classes?
- Would you attend cookery classes?
- Would you like to learn new skills?
- Would you like more childrens' activities?

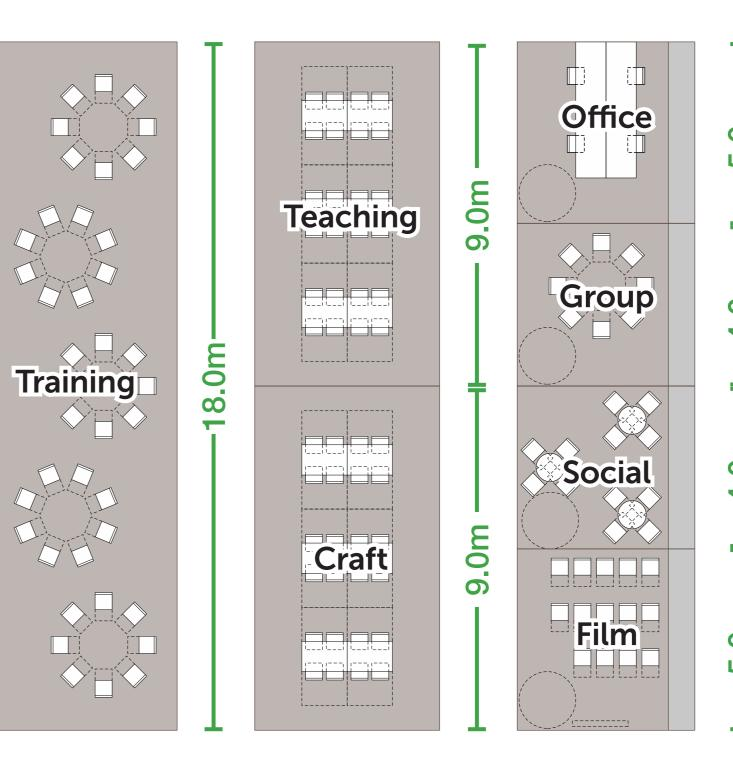


Training Room

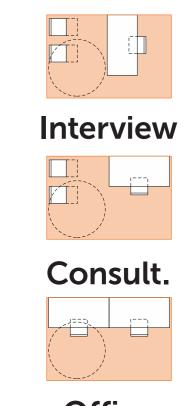




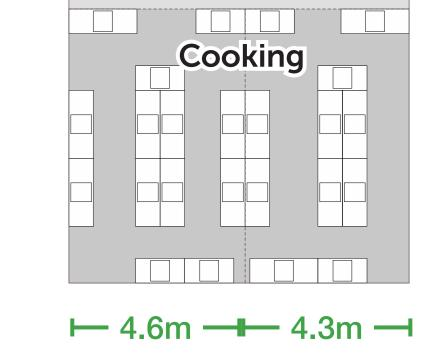
Group / Office spaces



Small spaces







Kitchen

⊢ 3.3m ⊣





















